

CONTENTS

2 INTRODUCTION

- 3 NEIGHBORHOOD CONTEXT AND OUR SKID ROW
- 4 GUIDING PRINCIPLES
- 5 **RECOMMENDATIONS**

6 STREET SCENES

- 7 SAFETY ZONES
- 8 **REST STOPS**
- 9 **"THE ROW"**
- 10 **COMPONENTS**

FENCES

- SHADE 11 12 STORAGE 13 VENDING TRASHCANS UTILITY POLES ELECTRICAL 14 15 CHARGING 16 COMMUNICATION 17 COOLING SIDEWALKS/STREETS 18 WATER COLLECTION 19 MOBILITY 20 TRASHCANS 21 SEATING/LANDSCAPE/SIGNAGE 22 BIKE RACKS
- 23 BIKE STORAGE
- 24 BATHROOMS AND SHOWERS
- 25 STORAGE FACILITIES

Design Sourcebook Project Team

Lorcan O'Herlihy Architects [LOHA]



Lorcan O'Herlihy, FAIA Ian Dickenson Chris Gassaway Patricia Bacalao

Theresa Hwang Rosten Woo & Tiffanie Tran

A Publication of the Skid Row Housing Trust

INTRODUCTION

The Our Skid Row Urban Design Sourcebook proposes a modular, kit-of-parts approach to multi-functional street utilities and furniture, providing context-based solutions focused on safety, places of rest, and access to basic services like showers, bathrooms, drinking water, safe storage, seating, shelter, shade, community wayfinding, recycling and trash collection, information and utilities.

The design guidelines evaluate the various physical conditions found in Skid Row along a set of spatial criteria – walls, sidewalks, curbs, lighting, streets, and vicinity to public services – to determine the scale, distribution, location and programmatic elements of the interventions. This process adapts and reorganizes typical existing street infrastructure and hybridizes the kit-of-parts to meet diverse neighborhood needs.

Informed by the recommendations of <u>Our</u> <u>Skid Row</u>, this sourcebook suggests new ways that urban design can provide basic services that can be strategically mobilized and deployed to bring vital resources directly to public streets. Homelessness has multiple causes and symptoms, so no singular solution can offer exhaustive relief. The Our Skid Row Urban Design tbook proposes multiple approaches, quickly deployed and adapted, to ameliorate the basic day-to-day challenges of homelessness and create safe, clean, habitable environments to empower the transition to more permanent options.

In the spirit of the resourcefulness and creativity found in Skid Row, the design of these elements lends itself to multiple uses that can be easily combined and appropriated for a variety of needs. In the end, these urban interventions will belong to the community to adopt and repurpose as needed, over time becoming an integral part of the backdrop of Skid Row. - Lorcan O'Herlihy Architects [LOHA]

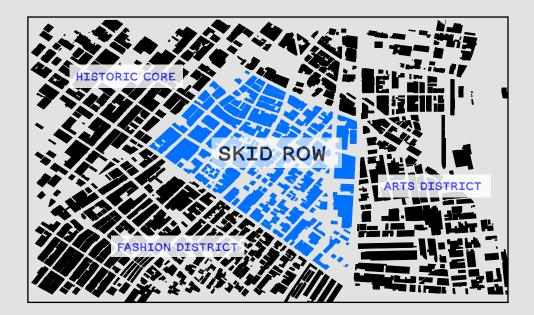
NEIGHBORHOOD CONTEXT

Skid Row is a 50 block and 0.4 square mile neighborhood in downtown Los Angeles that has an estimated total population of 10,000 residents. (2010 Census)

Over two-thirds of the population is male. Approximately 60% are African-American, 14% Caucasian and 11% Latino. The median household income is just over \$11,000, less than a quarter of the Los Angeles average of \$46,000. (2011 City Data)

Approximately, over one-third of the population is homeless, with over 3500 people living in temporary beds in shelters or on the streets (2014 Los Angeles Homeless Services Authority), making Skid Row the site of the highest concentration of homeless individuals in the United States.

Although historically a transient community, Skid Row has grown into a place of permanence with long-time residents that have created a strong social fabric that supports extensive grassroots organizing efforts to strengthen the neighborhood. The physical infrastructure does not appropriately support the equitable growth of the community, and the perceived narrative of Skid Row does not reflect the culture of resiliency and innovation.



OUR SKID ROW

The Our Skid Row Urban Design Source Book is built upon <u>Our Skid Row</u>, a community planning process that took place 2014–2015. <u>Our Skid Row</u> is a collective vision that redesigns Skid Row as a place that actively supports recovery and provides resources for the existing low-income community. It imagines new ways that a city can develop to prioritize people and place. Our Skid Row celebrates the history and residents that call this neighborhood home. Over a year and a half, <u>Our Skid Row</u> gathered residents to share stories about the importance of Skid Row, impart lessons on the struggles of the neighborhood and design solutions to improve the area and enhance the community in which we would like to live.

The development process for <u>Our Skid Row</u> was rooted in the expertise of the existing resident community. We implemented a spectrum of participatory activities with multiple points of entry for engagement to ensure there were several and varied opportunities for participation. Programs included community-engaged asset mapping, participatory visioning sessions, a mobile participation station, and design resources workshops. We held over 25 opportunities for involvement that ranged from sidewalk interactions to 4 hour-long design charrettes. Attendance and participation was measured at over 600 engagements, with over 380 unique participants, representing over 40 different communities across Los Angeles County, with many participants returning for several events.



OUR SKID ROW GUIDING PRINCIPLES:


From the design solutions workshops, a series of guiding principles emerged that outline a thriving and equitable neighborhood. Six major categories of improvement were identified as:

FUNDAMENTAL HUMAN NEEDS:

- All residents should have the option to permanent housing
- Everyone needs to have access to public hygiene facilities, including showers, bathrooms, clean water and a place to store belonging while accessing services, 24 hours, 7 days a week
- All residents should have sustained access to healthy food
- Ensure residents are involved with decisions related to the community

COMMUNITY SAFETY:

- Ability to move, live, play and work with security and a sense of dignity and independence
- Equal rights for all residents
- Reinforce cultural competency
- Prioritize pedestrians over vehicles
- Support more community-led initiatives



- Access to physical healthcare, mental health, and substance abuse counseling 24 hours/7 days
- Wellness resources that encourage a holistic lifestyle with exercise and spiritual well being
- Access to healthy food options
- Everyone should live in a sustainable neighborhood supporting energy, water, and material efficiency and conservation

RECREATION AND LEISURE:

- High quality open and green spaces accessible for all residents for extended periods of time
- Non-clinical programs and amenities that support growth, recovery, and rest
- Ensure residents have the ability to rejuvenate and grow

S ECONOMIC DEVELOPMENT AND EDUCATION:

- Accessible educational resources to support professional development
- Ample job opportunities for local residents
- Sustained resources to support the development of local businesses and patronage
- More opportunities for outside investment for community-supporting enterprises

CREATIVITY AND SELF-EXPRESSION:

- Resources to develop the existing creative class and arts economy of Skid Row
- Well-supported artistic outlets to have Skid Row residents tell their own stories
- Promote neighborhood identity and social connections

OUR SKID ROW RECOMMENDATIONS:

All the design workshops generated the foundation for Our Skid Row community vision. Highlights are listed below.

IMMEDIATE IMPROVEMENTS:



More trashcans and daily sanitation services

Create Rest Stops with mobile showers, bathrooms, drinking foundations and storage facilities

Create Safety Zones that have 24/7 programming in conjunction with partner organization. No drug or alcohol use permitted.

Invest in community wayfinding signage and cultural banners

S Install public art by Skid Row residents

COMMUNITY PLANNING PILOTS:



Welcome Stations- information kiosks for neighborhood resources and services, tourist information and general orientation information

"The Row"- Establish 6th Street as a corridor of economic and cultural development along the 6th Street major retail and commercial avenue, linking the 6th Street Viaduct, Arts District and downtown with Skid Row

PERMANENT INFRASTRUCTURE:

- More Low Income and Permanent Supportive Housing
 - More rental subsidies for low income housing
 - More capital for construction for affordable housing
 - Fast-track affordable housing projects
 - Linkage housing and community benefits funds
- Establish Dash lines and accessible bus stops
- Implement Complete Streets and Slow Zones: multi-modal transit and pedestrian safety

Support People Streets: transform under-utilized streets for public space, shared streets, parklets, and green alleys

Our Skid Row was a project of Skid Row Housing Trust.

Community Partners:

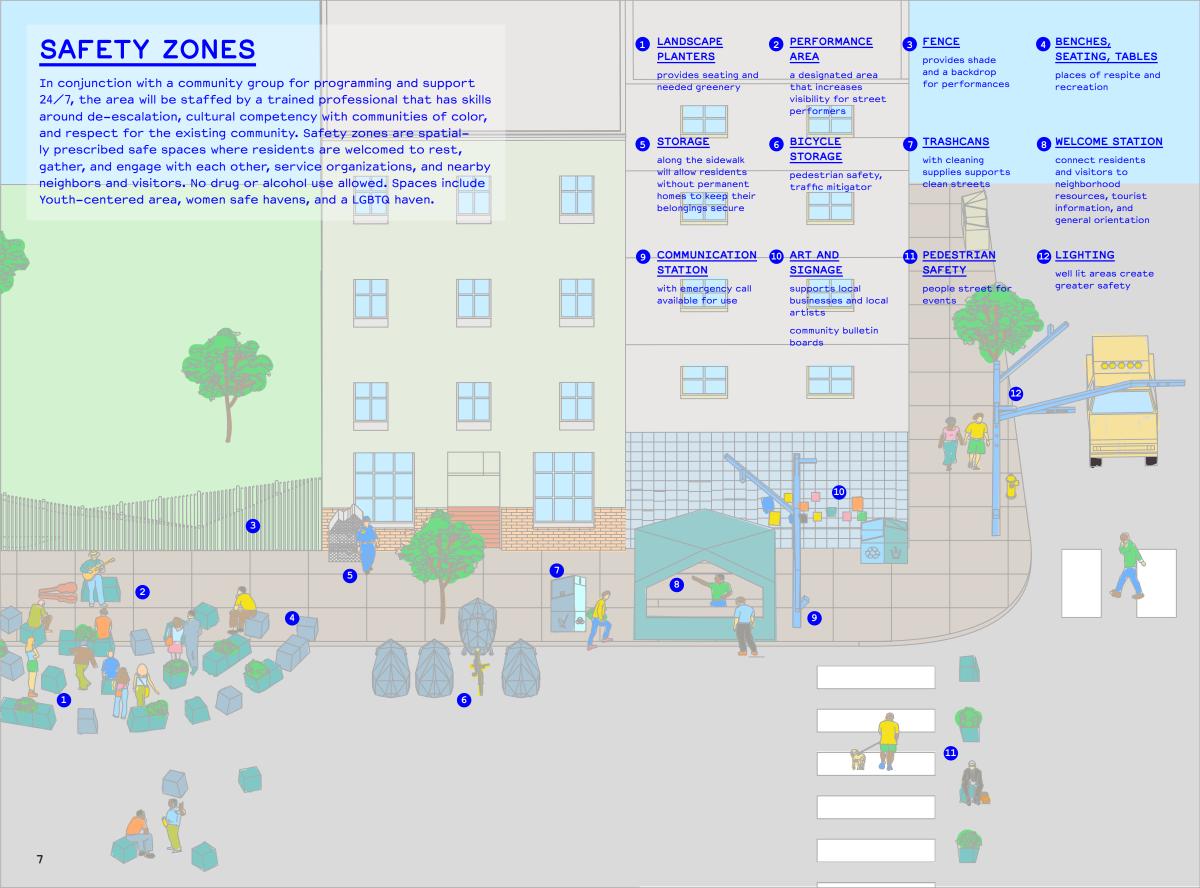
Downtown Women's Action Coalition, Downtown Women's Center, Lamp Community Arts Program, Los Angeles Community Action Network, Los Angeles Poverty Department, United Coalition East Prevention Project and the Skid Row Residents working group

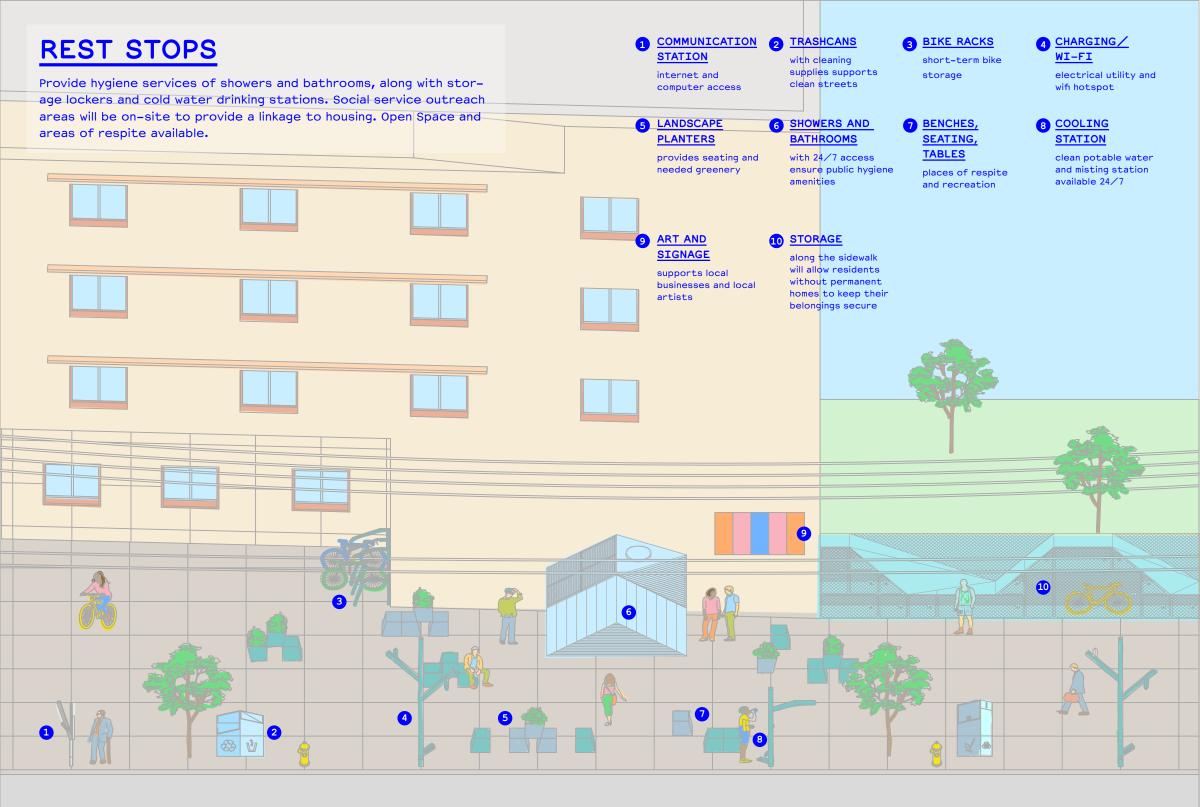
STREET SCENES

Community Anchors are micro-neighborhood centers and destinations that are focused places of interaction. Community anchors in the short term will provide hubs for access to services and safety for the existing community, but in the long term serve as place-making nodes for neighborhood activities.

These Street Scenes are a series of architectural studies by Lorcan O'Herlihy Architects, inspired by the residents' vision, <u>Our Skid Row</u>. LOHA participated in several <u>Our Skid Row</u> workshops, directly listening to residents' concerns and design solutions for Skid Row.

These Street Scenes are meant to serve as inspiration and by no means comprehensive or the only solution.





"THE ROW"

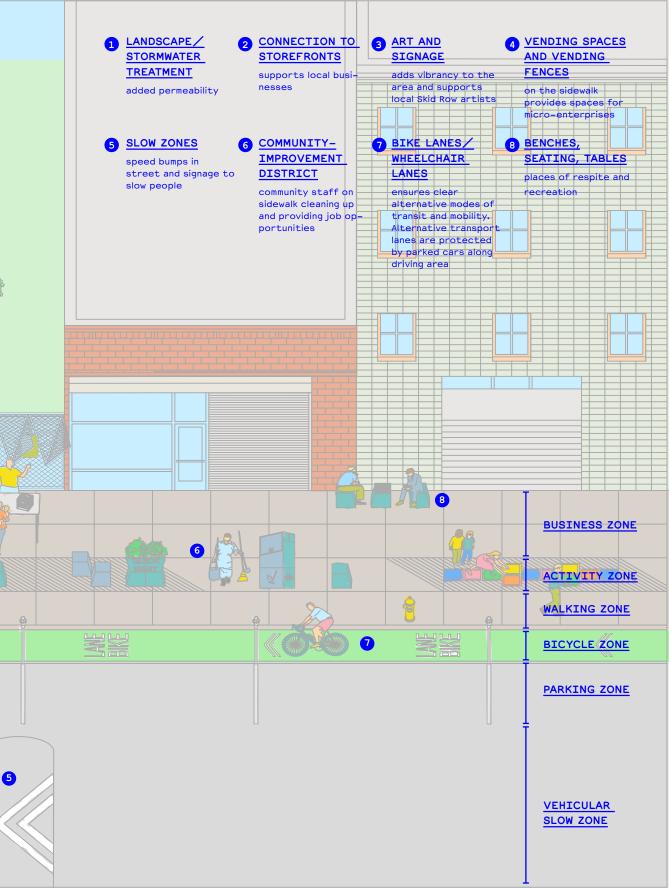
STREET CAFE

2

"The Row" is a mixed use corridor of economic and cultural development. This will be the major commercial corridor linking Downtown LA to the Arts District and 6th Street Viaduct. Social enterprises, job training centers, and cultural spaces that support Skid Row residents will be incentivized along this corridor. Highlights areas of economic development along 6th Street with active storefronts that support small business, resident-led business incubators with additional areas for vending and sidewalk micro-enterprises in the public realm. The Street Scene also shows a "Complete Street" with bike/wheelchair lanes, along with speed bumps in the road to slow traffic. "Slow Zone" are specific areas that prioritize pedestrian safety over automobiles. Speed bumps, paving, and signage signal to automobiles this is a 25 MPH zone.

3

4



1

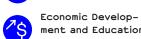
STREETSCAPE COMPONENTS

The following is a catalog of urban design street elements needed in the Skid Row neighborhood. The design and function of each element is specific to the place and culture of Skid Row. Some of the elements are tweaks to traditional streetscape elements, others are completely new interventions necessary to actively support the community. We accommodate for bodies, shopping carts, and tents- they are important aspects of the urban design landscape but introduced by the individual.

FENCE #1 (SHADE / DISPLAY)

CATEGORY

Healthy Living



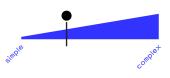
ment and Education

Recreation and Leisure

BUDGET

\$\$\$\$\$

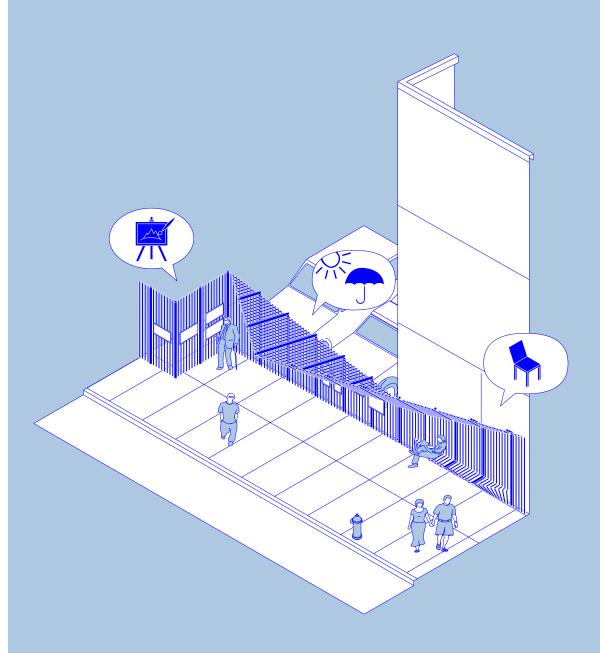
IMPLEMENTATION



PURPOSE

Fences in Skid Row should be more active and serve multiple purposes aside from demarcating private property. Fences can be infrastructure for murals and wayfinding signage, shade, seating and economic development.

A standard wrought iron fence is bent and manipulated to provide opportunities for shade and seating. Fences are also an opportunity to display and sell art or other articles.



FENCE #2 (STORAGE)

CATEGORY

BUDGET

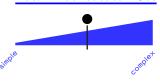
\$\$\$\$\$

PURPOSE

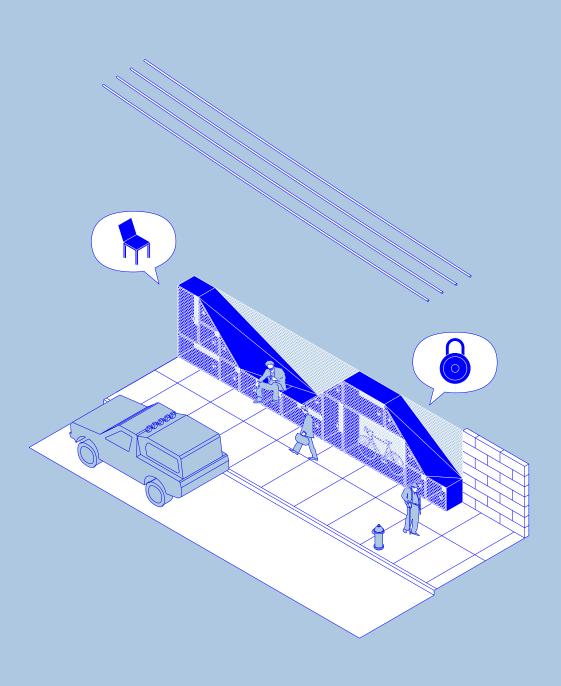
Fences in Skid Row should be more active and serve multiple purposes aside from demarcating private property. Fences can be infrastructure for murals and wayfinding signage, shade, seating and economic development.

IMPLEMENTATION

Community Safety



The storage facility takes the standard chainlink fence, common throughout Skid Row, and simply adds on an extra layer of chain-link to secure property. This modifiable design can be easily integrated into existing public streets.



FENCE #3 (SHADE / VENDING)

CATEGORY

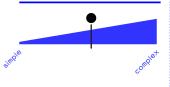
PURPOSE

Economic Development and Education

BUDGET

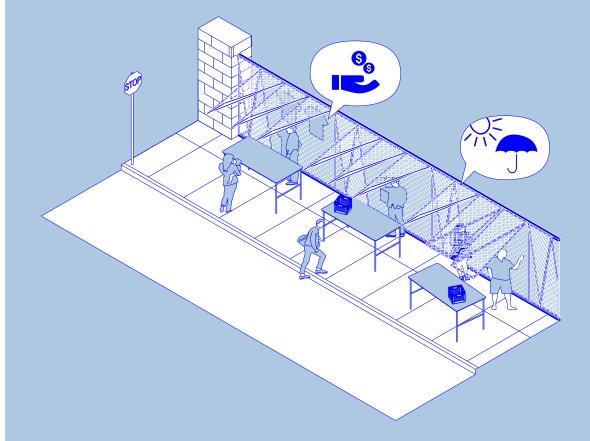
\$\$\$\$\$

IMPLEMENTATION



Fences in Skid Row should be more active and serve multiple purposes aside from demarcating private property. Fences can be infrastructure for murals and wayfinding signage, shade, seating and economic development.

This chain-link fence is triangulated to fold up to denote space and create shade for a popup market. These sidewalk markets can generate earned income and serve as a first step towards economic independence.



UTILITY POLE #1 (EMERGENCY)

CATEGORY

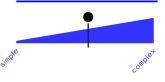
PURPOSE

Community Safety

BUDGET

\$\$\$\$\$

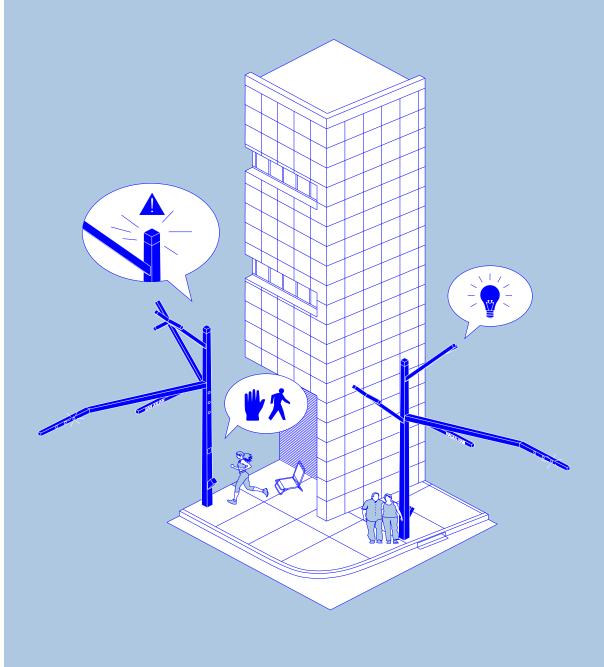
IMPLEMENTATION



The installation of emergency call stations can provide immediate assistance for physical health, mental health, substance abuse, and immediate danger.

Traffic lights are also opportunities for additional lighting, wayfinding, signage, and communication, creating safer conditions for pedestrians and residents.

Located on highly-visible and active street corners in the community, these utility poles are scaled and positioned to establish well-lit, unique markers, identifying safe areas from a distance



UTILITY POLE #2 (CHARGING)

CATEGORY

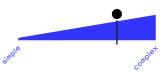
PURPOSE

Community Safety

BUDGET

\$\$\$\$\$

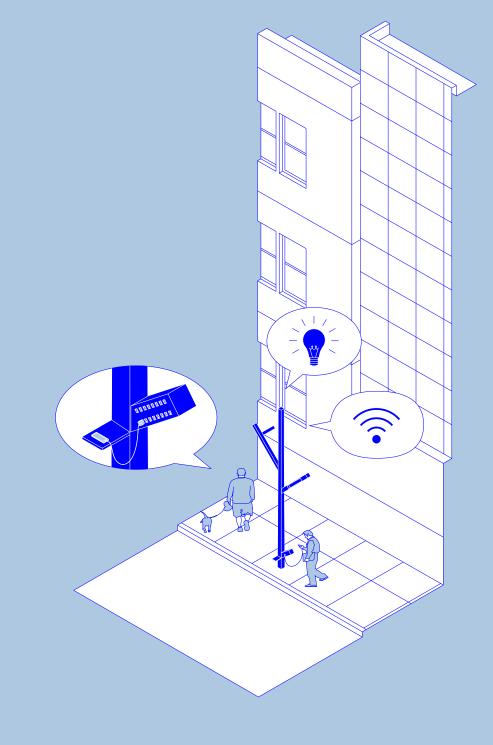
IMPLEMENTATION



The Charging Station will provide a place to charge cell phones and access Wi-Fi for personal and professional matters.

Unobtrusively located in typical mid-block conditions appropriate for protracted use, the Charging Station provide access to resources rarely found in public streets.

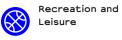
When paired with additional shaded elements, such as landscape, these mid-block zones create safe spaces for comfortable respite.



UTILITY POLE #3 (COMMUNICATION)

CATEGORY

Community Safety



BUDGET

\$\$\$\$\$

16

IMPLEMENTATION



Safety There

PURPOSE

There is no public infrastructure to support communications via telephones or internet. Access to the internet and online resources is necessary for most aspects of modern life. Meanwhile, many Skid Row streets are not welllit, creating unsafe conditions. An adaptation of a standardized street light, this multi-pronged utility pole resolves some of these issues while formally suggesting its various functions. This will ensure all residents have an outlet for communication and connections: a 21st century phone booth.

In the community, there is currently no public infrastructure to support communications via telephones or internet. The Communication Station will provide a place to charge cell phones, access the internet, and make phone calls. This will ensure all Skid Row residents have an outlet for communication and connections: a 21st century phone booth.

UTILITY POLE #4 (COOLING)

CATEGORY

PURPOSE

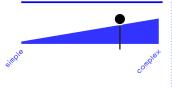
Fundamental Human Needs



BUDGET

\$\$\$\$\$

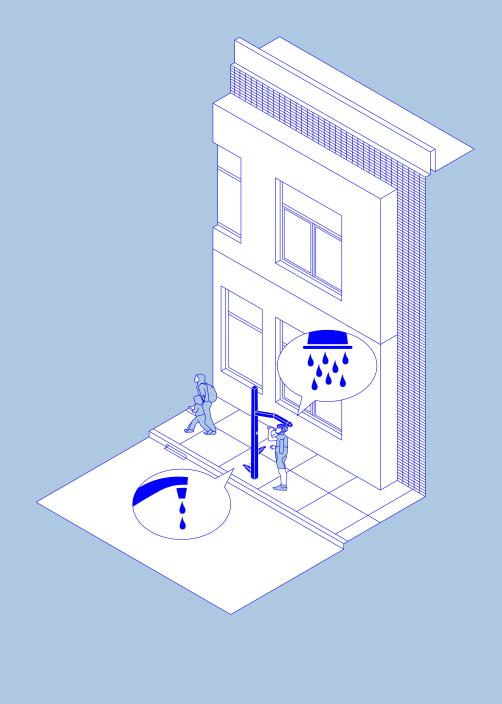
IMPLEMENTATION



To provide safe and clean water for drinking and

cooling 24/7 throughout the neighborhood that is well maintained and fully accessible.

The homeless often face issues locating safe drinking water, a public health concern that leads to dehydration and other health issues. Combining a drinking fountain with a misting/ cooling station as a piece of standard street infrastructure provides vital relief in the summer months.



SIDEWALKS/STREETS (WATER COLLECTION)

PURPOSE

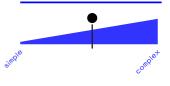
CATEGORY

Healthy Living

BUDGET


\$\$\$\$\$

IMPLEMENTATION



Patching sidewalks with a softer surface, like permeable concrete or grass pavers, will allow more water to percolate into the soil and provide relief for the overwhelmed existing stormwater drainage system. This will help protect the homeless in the event of seasonal storms and flooding, which can damage belongings and cause exposure to illness-bearing bacteria.

By reducing the amount of concrete in the sidewalk, these green permeable patches will also help minimize the heat island effect commonly found in dense, urban areas.



SIDEWALKS/STREETS (MOBILITY)

community wayfinding.

CATEGORY

PURPOSE

Healthy Living

Leisure

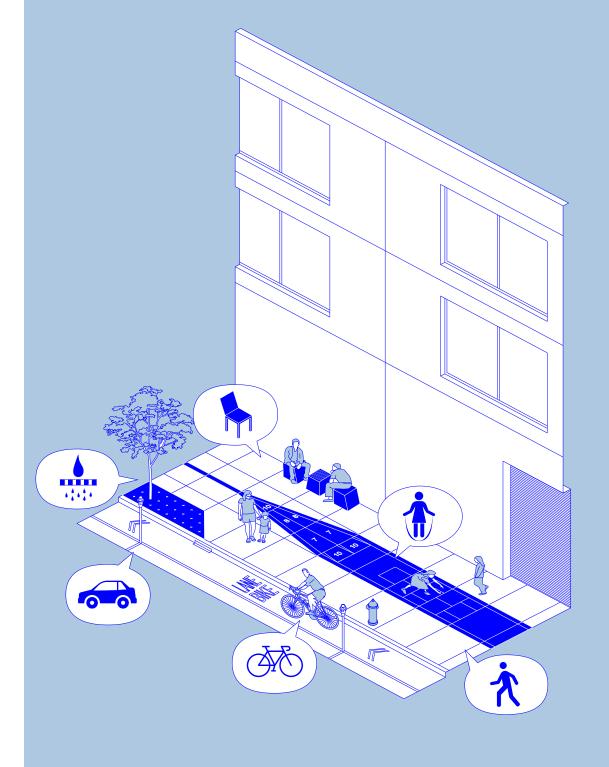
BUDGET

\$\$\$\$\$

IMPLEMENTATION



Improving pedestrian, bicycle, and car safety, and access to and throughout Skid Row will help in community connectivity while resolving isolation problems. When controlled and monitored, the sidewalk can become a safe, active place for informal gatherings and play. By applying various surface treatments, streets and sidewalks can also become opportunities for recreation or



TRASHCANS

CATEGORY

Fundamental Human Needs

Healthy Living

BUDGET

\$\$\$\$\$


IMPLEMENTATION



PURPOSE

Dedicated bins for recycling, trash, used needle collection, clothing donation, and cleaning supplies storage can be placed either in groups or as singular units in areas lacking in access to proper disposal methods. This modulation allows these units to be spread throughout the community – combined and clustered during events or used individually on a daily basis.

A designated area for disposable trash can be placed along the sidewalk at every corner and emptied daily. This allows for passersby to discard trash and for sidewalk residents to dispose of their daily refuse. This is also a designated area to place recyclables for city pick up that also allows for easy can collection. Additionally, a donation platform allows for good condition items to be donated for public use. Items include clothing, blankets, food, and other items that can be reused by residents in the area. Cleaning supplies such as brooms, cleaning agents, and other materials allow sidewalk residents to clean up their immediate public space.



SEATING, LANDSCAPE, SIGNAGE

CATEGORY

PURPOSE



Developmen

Creativity and Self-expression

BUDGET

\$\$\$\$\$

21

IMPLEMENTATION



Based on their configurations, these 5-sided cubes can form blocks of planters or seating, adding green spaces to this landscape-poor neighborhood. These multi-functional elements also provide opportunities for community wayfinding or storytelling, functioning as bulletin boards for community announcements or store signage. These elements can also mitigate traffic and control community circulation day-today or during special events.

These elements provide planters, shade and green space while simultaneously acting as seat-ing and tables.

These planters are also available to the community for planting small, individual gardens, fostering a sense of ownership and caretaking.

Additional signage will point out landmarks of interest to encourage visitors to meander through Skid Row. This will be an opportunity for local artists to collaborate on public art pieces. This signage can also commemorate history and important people in the community.

BIKE RACKS

CATEGORY

Healthy Living



BUDGET \$\$\$\$\$


IMPLEMENTATION



PURPOSE

To provide secure areas to lock bikes for short term usage.

Bicycles provide mobility and are often the primary mode of transportation throughout the communityt. Visible, integrated sidewalk bike racks can safely secure these valuable assets.



BIKE STORAGE

CATEGORY

Healthy Living

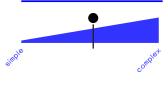


Recreation and

BUDGET


\$\$\$\$\$

IMPLEMENTATION





To provide secure areas to lock bikes for long term usage for over 8 hours a day. This will allow residents to go to work and complete errands while ensuring their property is secured properly. This also provides storage for helmets, pumps, and other bike related accessories and acts like a garage.



BATHROOMS AND SHOWERS

CATEGORY

BUDGET

\$\$\$\$\$

Needs

ГП

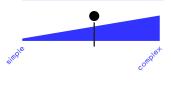
PURPOSE

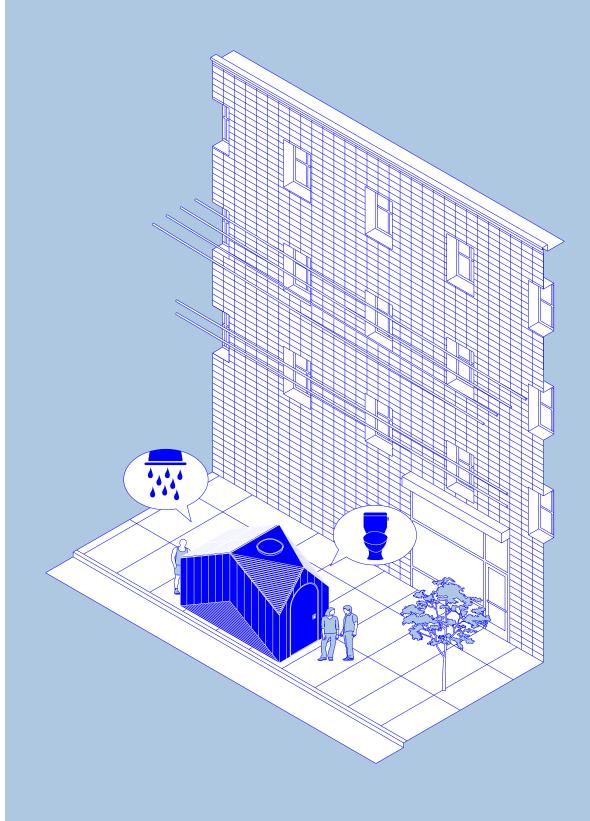
Fundamental Human To provide safe, clean and decent public restrooms and showers 24/7 throughout the neighborhood that is well maintained and fully accessible.

> Public bathrooms can be installed on wider sidewalks or in vacant lots, providing much-needed access to hygiene and sanitation in a more private setting.

IMPLEMENTATION

Healthy Living





STORAGE FACILITIES



PURPOSE

Healthy Living Economic Development and Education



BUDGET

\$\$\$\$\$

IMPLEMENTATION



Storage along the sidewalk will allow residents without permanent homes to keep their belongings secure while they run errands, shower, go on interviews, talk a walk, etc. This will ensure their belongings are not seized improperly or stolen and they can access their belongings 24 hours, 7 days a week.

One of homelessness' main challenges is a lack of access to safe storage facilities. Many are faced with having to continuously transport belongings or leave them open to theft or pickups. Adding more storage lockers is a proven, easy solution that can be a first step in providing additional flexibility and options to ease the burden of homelessness.

When sidewalk conditions allow, larger storage units can be adapted to fold down to add seating opportunities and places of rest. The storage lockers are made of a porous chain-link material for ease of maintenance.

